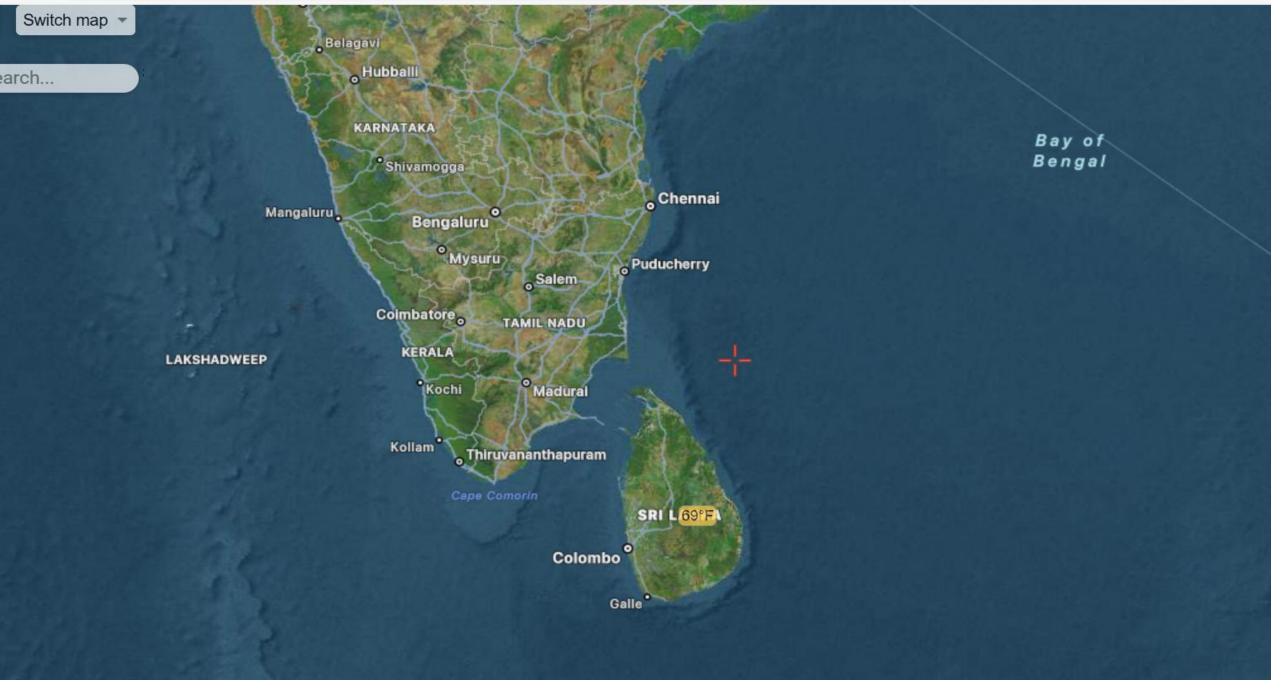
African Swine Fever out break in Sri Lanka

Tharaka Prasad BVSc MSc

Director Wildlife Health

Department of Wildlife Conservation, Sri Lanka



S

History of onset ASF

- Not cleared history but guess it has reported early October 2024 in western province of Sri Lanka and further spreads other areas.
- Officially announced its ASF by Sri Lankan Goverment, Affected 130 pig herds/farms and Wild boars outside and inside PAs.
- Case origin is also Unknown.??
- First Wild case reported in UVA region (Yala NP) on **15 October 2024**
- Majority of the Wild samples sending as long bones.
- Reported as +Ve for both PRRS and ASF by a Realtime PCR.@ VRI Kandy through VIC Monaragala.

Death of Wild bores

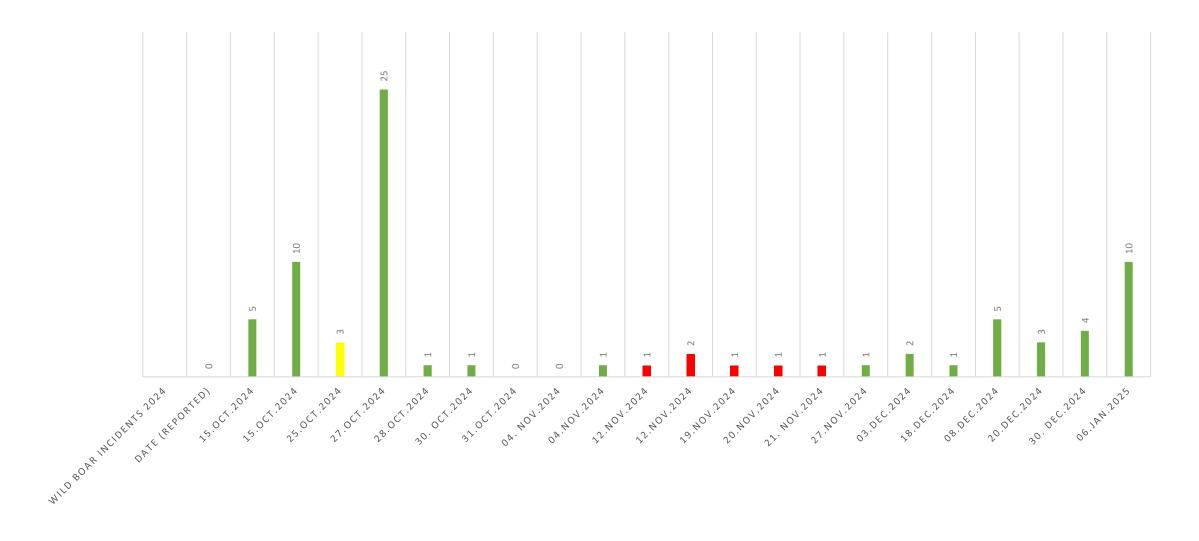




Collection of Data by DWC,

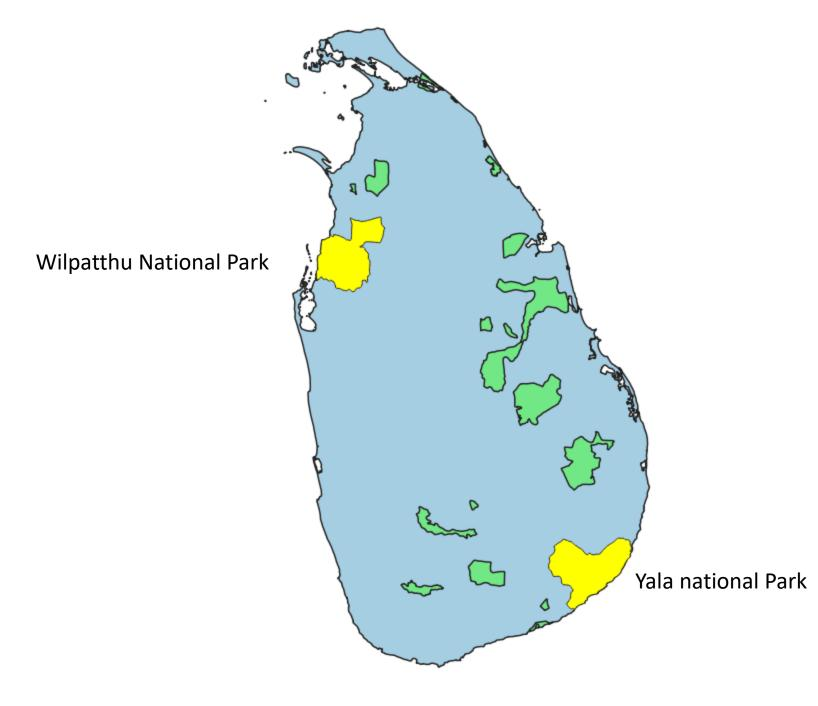
- introducing hot line 1992, and WhatsApp.
- Two localities of PAS reported near the Park bungalows.
- Banding caring uncooked pork products to National Parks by all public & staff.
- Officials and Public Reported data recorded daily
- Requested to carcass disposal method when reported out side the PAS from authorities of Local government prevents further spreads.

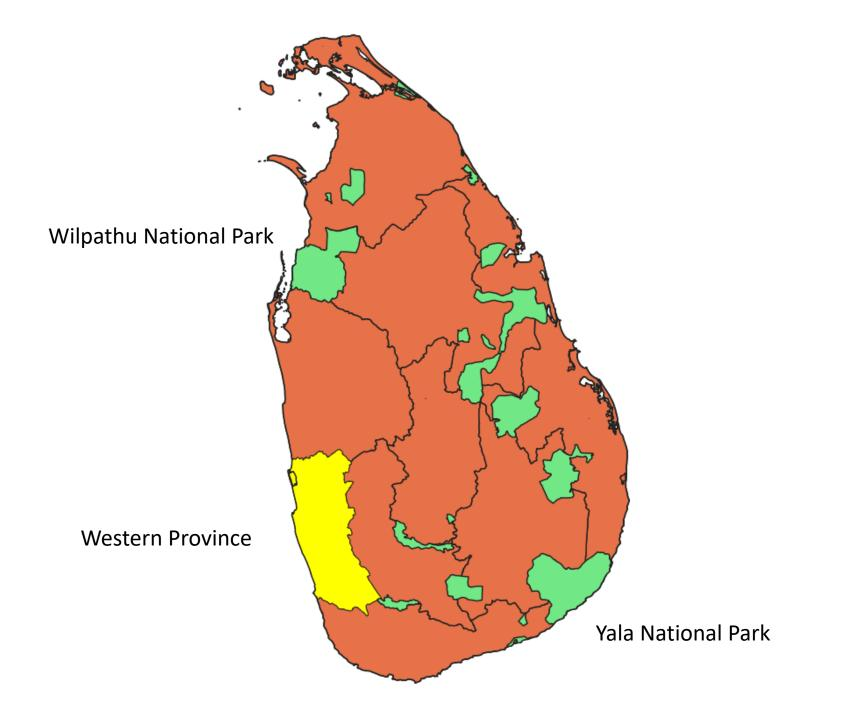
WILD BOAR DEATH'S SL



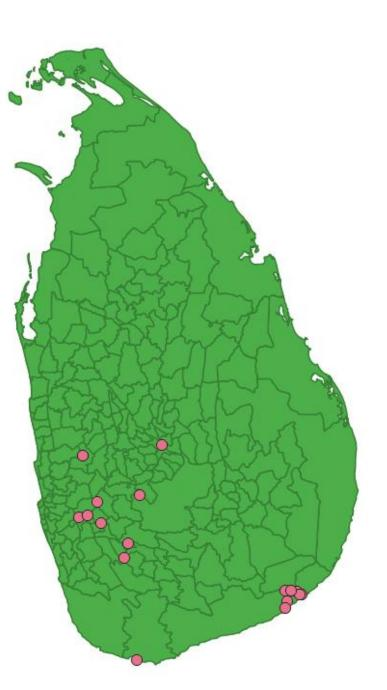
7

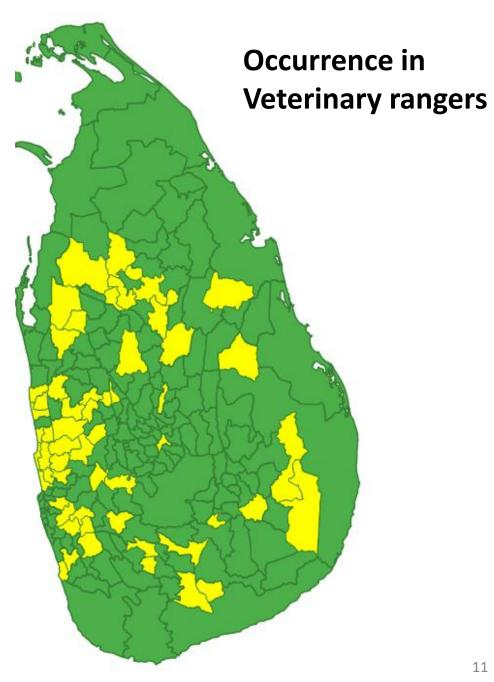
Browser	deta	GRASS Tools No mapset is open. You can open a GRASS mapset from the browser using the mapset item's context menu action <i>Open mapset</i> . Modules Region Image: Filter Image: Filter GRASS MODULES Image: GRASS shell Image: Filter GRASS shell Image: Create new GRASS location and transfer data into it File management Region settings Projection management Reaster Vector Imagery Temporal Database Convert coordinates Help Help
Q Type to locate (Ctrl+K)	Coordinate 83.241,6.788 & So	icale 1:3502917 🗸 📓 Magnifier 100% 💠 Rotation 0.0 ° 💠 🗸 Render 🛞 EPSG:4326 📿











8/17/2024 7:12 am

පුරුණ ගෙඩනැගිල්ල |...

Hubaha Jungle Eco Resort Yala Kataragama



Yala National Park block 1

MAGAMPURA ECO VILLAGE RESORT

OYala Block 1

Yala National Park

ASF2

ASF1

මගල්මහා විහාරය | Magul Maha Viharaya

Data SIO, NOAA, U.S. Navy, NGA, GEBC Image © 2025 CNES / Airbus © 2023 Google Image © 2025 Airbus Continued Monitoring. 70 Sq.km

Bordering by Sea, River



Imagery Date: 1/30/2024 6º23'32 35" N 81º23'24 98" E elev 34 m eve alt 30.27 km